National Parks & Wildlife Service

Lough Forbes Complex SAC (Site code 001818)



Raised Bog Restoration Plan (Report)

Version 2

October 2022

Contents

1	INTRO	DUCTION	1
	1.1 F	Purpose of the Restoration Plan	1
	1.2 L	OUGH FORBES COMPLEX SAC	1
	1.3 S	ITE-SPECIFIC CONSERVATION OBJECTIVES	2
2	RESTO	PRATION MEASURES AT LOUGH FORBES COMPLEX SAC	3
_		NTRODUCTION	
		BLOCKING OF HIGH BOG DRAINS	
		BLOCKING OF DRAINS ON CUTOVER BOG	
	2.4 F	REMOVAL OF FORESTRY/TREE CLEARANCE	6
		CELL BUNDING	
	2.6	GENERAL SITE MANAGEMENT	7
3	DRAIN	IAGE MANAGEMENT PLAN	8
4	COMN	/UNITY BENEFITS	8
5	RESTO	PRATION PLAN IMPLEMENTATION	q
,		PREPARATORY ACTIONS	
		PROGRESS TO DATE	
	5.2.1	Hydrological characterisation	
	5.2.2	Review of proposed restoration measures in line with best practice at time of	0
	implementation		10
	5.2.3	Detailed ecological surveys	
	5.2.4	Landownership Investigations	11
	5.2.5	Stakeholder consultation and community engagement	
	5.2.6	Compensation/land acquisition	11
	5.2.7	Appropriate Assessment Screening	12
	5.2.8	Compilation of tender/construction documents and Health & Safety file	12
	5.2.9	Surveying setting/out of the Works	
	5.2.10	,	
	5.2.11	, , , , , , , , , , , , , , , , , , , ,	16
	5.2.12	Update of restoration plan to outline Works completed and remaining Works	
	required in future		16
6	REFER	ENCES	20
7	GLOSSARY & ACRONYMS		21
N 4	lance		
۱V	laps:		
		ugh Forbes Complex SAC Boundary	
M	an ノーI^	UIAN FORNES COMMINY SAC RESTORATION PROMOSAIS	1 2

1 Introduction

1.1 Purpose of the Restoration Plan

This restoration plan has been developed by National Parks and Wildlife Service (NPWS) of the Department of Housing, Local Government and Heritage to set out proposals for restoration of raised bog and associated habitats at Lough Forbes Complex (Ballykenny Bog and Fisherstown Bog) Special Area of Conservation (SAC) (001818). This plan identifies technically feasible restoration measures for the various zones of the bog including the high bog, cutover bog and surrounding margins and provides details of progress on implementation of their restoration plan.

The restoration measures set out will enable nature conservation targets for Active Raised Bog (ARB) at this SAC to be met. Although the focus of the restoration plan is on ARB habitat, it is anticipated that restoration measures will also benefit other peatland habitats and can contribute to socioeconomic benefits for the local community, improvements to biodiversity and reduced carbon emissions. Monitoring of this restoration plan will be undertaken to ensure that the intended restoration measures are successfully contributing to the achievement of the site-specific targets for ARB at Lough Forbes Complex SAC.

Action 1.1: Develop restoration plan further in partnership with stakeholders.

This restoration plan will be developed further in conjunction with stakeholders to ensure that restoration is carried out in such a way that the conservation requirements of the site can be met, whilst minimising any impacts on adjacent land and maximising benefits to the local community. The plan will develop and change over time through input from stakeholders and **will be considered a living document**. The primary aim of this restoration plan is to ensure site-specific conservation objectives for Lough Forbes Complex SAC can be met.

Section 2 of the restoration plan sets out the restoration measures that have been proposed for Ballykenny Bog and Fisherstown Bog. Section 3 outlines how a drainage management plan for Ballykenny Bog and Fisherstown Bog has been developed to support the implementation of this restoration plan. Section 4 describes potential for community benefits to be explored through the plan and section 5 outlines progress with implementation of the plan.

Map 1 outlines the location and extent of Lough Forbes Complex SAC. Map 2 illustrates the restoration measures for Ballykenny Bog and Fisherstown Bog that have been implemented to date as well as any proposed/outstanding restoration measures to be implemented at Ballykenny Bog and Fisherstown Bog.

This document provides an outline of the restoration plan but is supported by detailed datasets that are available on the NPWS Restoration Maps Viewer. This map viewer provides NPWS with an up-to-date view of all restoration plan details and supporting information including status of landowner investigations, landowner consent, progress with construction and details of proposed and remaining restoration measures.

1.2 Lough Forbes Complex SAC

Lough Forbes Complex (SAC) consists of a number of different habitats, centred on the lake formed by a broadening of the River Shannon. As well as the lake itself, there is also a series of raised bogs, callow grasslands and a variety of other aquatic and terrestrial habitats to the west of Newtown Forbes on the Longford/Roscommon border. Two raised bogs, located on the south-eastern shore of Lough Forbes, are known as Ballykenny Bog (to the north) and Fisherstown Bog (to the south). The two bogs are separated by an area of callow grassland and the Camlin River.

The SAC has been selected for five Annex I habitats. The peatland habitats for which the site has been selected are:

- [7110] Active raised bogs*
- [7120] Degraded raised bogs still capable of natural regeneration
- [7150] Depressions on peat substrates of the Rhynchosporion

This restoration plan has been developed to address restoration measures for these peatland habitats.

Ballykenny Bog is located in county Longford, 6.5km north-east of Longford town. It lies approximately 2km to the north of Brown Bog (SAC 002346) and immediately north of Fisherstown Bog. Lough Forbes and the River Shannon forms the western edge of the bog, while the Camlin River runs to the south. Castle Forbes Estate borders the northern edge. Corlehan Wood that is a mixed woodland lies between Lough Forbes and the bog on the western edge. Ballykenny Bog is unusual in that some of the margins are intact, a rare feature in the Irish midlands. Between the Camlin River and the bog, a complete transition from raised bog to callow grasslands can be seen.

Fisherstown Bog is a good example of a midland raised bog that occurs just south of Ballykenny Bog. The River Camlin runs to the north-east, east, and south of the bog. Between the Camlin River and the bog, a complete transition from raised bog to callow grasslands can be seen.

The bog complex is of international importance as it comprises one of the last remaining examples of Shannon River edge bogs and they are also the most northerly intact bogs adjacent to the River Shannon. Significant restoration Works comprising drain blocking have been completed by NPWS on the high bog at both Ballykenny and Fisherstown Bog and a section of cutover at Ballykenny bog.

1.3 Site-specific conservation objectives

Detailed site-specific conservation objectives (SSCOs) aim to define conditions necessary in maintaining or achieving favourable conservation condition of a habitat or species at site level. The maintenance of habitats and species within sites at favourable condition will contribute to the maintenance of favourable conservation status of those habitats and species at a national level.

A conservation objective has been set for Lough Forbes Complex SAC for ARB habitat using attributes and targets based on parameters set out in the Habitats Directive. In summary, one of the key targets is to restore the area of ARB to 43.5 ha. The area of ARB was reported as 9 ha during the latest monitoring survey (Ballykenny surveyed in2011 and Fishertown surveyed in 2012) and it has been determined that there is potential for 33.5 ha of Degraded Raised Bog (DRB) to be restored to ARB on the high bog following restoration measures. There is also long-term potential for 1 ha of bog peatforming habitats (BPFH) to develop if restoration measures are undertaken on cutover areas. Several targets have been set for other attributes relating to the quality and condition of ARB habitat, including a target to restore adequate transitional areas to support/protect the active raised bog and the ecosystem services it provides. The restoration measures proposed by this restoration plan aim to achieve these targets. Further information on the SSCOs can be found in the Lough Forbes Complex SAC conservation objectives document (NPWS, 2015a) and the conservation objectives supporting document – raised bog habitats (NPWS, 2015b).

^{*}Priority habitats

2 Restoration measures at Lough Forbes Complex SAC

2.1 Introduction

Hydrological processes are key drivers of raised bog ecology, as raised bogs are predominately fed by precipitation. For ARB to develop or be maintained, mean water levels need to be near or at the bog's surface for most of the year. Seasonal fluctuations should not exceed 20cm below ground surface, and water levels in the peat should be within 10cm of the surface, except for very short periods of time (Kelly & Schouten 2002). Gentle slopes that limit intermittent lateral losses of water (through surface run-off) and encourage sustained waterlogging are the most favourable to achieve these conditions. These conditions may be maintained on steeper slopes in areas of focused flow (flushes) (Mackin et al., 2017a; Regan et al., 2020). However, it will not be possible to raise the water level to high enough levels across the entire high bog surface, particularly approaching marginal areas, to enable ARB to develop. Even in high bog areas that do not have potential for ARB to form, water levels should be raised as necessary to support habitat for the areas where ARB can occur.

The main aim of restoration on raised bogs is to maintain or improve the quality of existing areas of ARB or improve the hydrological conditions that will allow ARB to develop in areas with suitable topographic conditions (gentle slopes and/or areas of focused flow). This requires measures to be implemented on both the high bog and cutover areas. Measures implemented on selected areas of cutover will also help to minimise the impact that drainage and cutting has had on the hydrological integrity of the high bog and support a diversity of other transitional wetland habitats (e.g., wet woodland and fen), as well as the species they sustain. Once restored, these transitional cutover zones may provide further ecosystem services through flood attenuation and water supply maintenance and purification, increased carbon sequestration and improvements to the site's overall biodiversity value.

The main restoration measures that may be considered for improving hydrological conditions on raised bogs include:

- Drain blocking (includes drains on both high bog and the margins)
- Removal of forestry/tree clearance
- Installation of marginal dams
- High bog excavation/re-profiling
- Inoculation with Sphagnum species
- Bunding on high bog or cutover bog

Further details on each of these measures can be found in the Irish Wildlife manual No.99 'Best Practice in Raised Bog Restoration (Mackin et al., 2017b). Additional measures may be considered in particular instances where there are specific problems that are causing damage to an SAC. The most relevant restoration measures for Lough Forbes Complex SAC are outlined in Section 2.2 – 2.5 below.

2.2 Blocking of high bog drains

Blocking high bog drains slows the flow of water off the surface of the bog and increases the water table in the peat. Drain blocking is a proven and effective restoration measure on Irish raised bogs with minimal maintenance requirements. The approach has been demonstrated at a number of raised bogs in Ireland with very positive results evident in less than 10 years (**Figure 2.1**) as outlined by Fernandez *et al.* (2014a).

Sometimes, there are concerns from local communities living close to raised bogs that drain blocking

on the high bog will result in, or exacerbate, flooding. Blocking high bog drains, in fact, slows the flow of water off the bog potentially reducing the frequency and magnitude of flood events by restoring the hydrological function of the bog. To address these concerns NPWS have developed a drainage management plan for Lough Forbes Complex SAC, with further details of this plan outlined within section 3.



Figure 2.1 Example of a peat dam used to block a typical high bog drain.

Action 2.1: Block all remaining unblocked high bog drains at Ballykenny Bog and Fisherstown Bog.

Most of the high bog drains on Ballykenny Bog and Fisherstown Bog have been blocked with peat dams in the past as part of various restoration projects funded by NPWS. It is proposed that all remaining unblocked drains on the high bog surface of both Ballykenny Bog and Fisherstown Bog are blocked with peat dams. Ongoing monitoring of previous drain blocking activity is required to ensure dams do not fail over time. Details of the locations of blocked drains on the high bog can be found in Map 2.

2.3 Blocking of drains on cutover bog

Blocking of cutover drains slows the flow of water off the cutover areas and increases the water table in the surrounding peat. This can help to reduce the rate of infiltration through the high bog and can lead to conditions that allow peat to form on the cutover (**Figure 2.2**).

Drain blocking on cutover areas has been carried out at a number of raised bogs in Ireland to date, including Ballykenny Bog, resulting in the development of peat-forming vegetation on cutover areas. As with blocking of high bog drains, there are sometimes concerns from local communities living close

to raised bogs that drain blocking on cutover bog will result in, or exacerbate, flooding. Blocking drains on cutover bog can slow the rate at which water is lost from the bog therefore potentially reducing the frequency and magnitude of downstream flood events. This restoration measure is primarily focused on former spread-grounds and only in very rare occasions, where it is absolutely essential, includes agricultural land. Drains in these areas will only be blocked in agreement with landowners and where there is a suitable hydrological barrier such as a functional drain to prevent impacts outside of the restoration area.




Figure 2.2 Water table at the surface of cutover bog following successful drain blocking resulting in *Sphagnum* development less than 10 years after drain blocking (this was previously an area of bare peat)

Action 2.2: Block remaining functional drains on cutover areas within Ballykenny Bog and Fisherstown Bog.

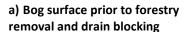
Some cutover drains have already been blocked on the eastern margin of Ballykenny Bog. However, there are several remaining drains to be blocked. In addition, ongoing monitoring of the dams already installed is required to ensure dams do not fail over time. Blocking of cutover drains may reduce ongoing subsidence of the high bog and in some areas will also lead to the development of peat forming habitats. It is proposed that other cutover drains are blocked, primarily with peat dams, with some plastic reinforcements where necessary to prevent erosion. The required conditions are for the

water table to be maintained at or close to the surface, therefore large areas of standing water or deep pools are not desired. Details of the locations on the cutover where it is proposed to block drains can be found in Map 2.

2.4 Removal of forestry/tree clearance

In the past numerous raised bogs were planted with conifers. This has resulted in significant impacts on the hydrological function of these bogs. Both site preparation Works, such as drainage and use of fertilisers, dries out and alters the natural bog vegetation, while the presence of growing trees lowers the water table further due to increased rates of interception and evapotranspiration. Felling of forestry is typically combined with other restoration measures including drain blocking, and when both are applied to a suitable area they can be extremely effective in raising water levels in the peat.

Felling of forestry as well as removal of trees growing sporadically is a proven restoration measure and has been used by Coillte at numerous raised bogs both on high bog and cutover, particularly as part of a number of LIFE funded restoration projects (**Figure 2.3**).



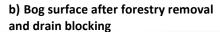




Figure 2.3 Example of the impact of felling forestry on a raised bog to restore more natural hydrological conditions

Action 2.3: Clear 4.5 ha of forestry within Lough Forbes Complex SAC.

There are coniferous forestry plantations on cutover bog at Fisherstown Bog. It is proposed that forests considered to be having an impact on the hydrology of the high bog will be felled. Details of the locations of forestry proposed for felling can be found in Map 3.

2.5 Cell bunding

Cell bunding involves the creation of individual cells, consisting of a cutoff walls extending into the peat substrate and protruding above the ground surface to create a water table close to or slightly above the gound surface (maximum depth typically 10-20cm). The approach permits the interception of laterally flowing groundwater by low permeability cutoff walls, while the surface bunds prevent lateral discharge of surface water; this also encourages recharge to the underlying water table, helping contribute to the water balance, while also maintaining an elevated water table in those areas up gradient of standing water. Due to topographic variability the depth of water will also vary resulting in enhanced ecological diversity across the bunded area.

Cell bunds are typically constucted by excavating a trench 1.0-1.5m deep, recompacting the excavated peat into the trench and constucting a bund 0.5-0.6m high above the ground surface (Figure 2.3). Water level control structures (pipes or overflow weirs) are incorporated into these cells as a means to regulate water levels and evenly distribute water across the site.



Figure 2.4 Example of existing cell bund constructed at Cloncrow Bog NHA (the vegetation in this photo has developed in the 2 years since cell construction)

Action 2.4: Construct 11.0km of cell bunds at Lough Forbes Complex SAC

It is envisioned that the Construction phase of the proposed restoration measures will commence in 2023. It is envisioned that 11km of bunding will be installed on the cutover at Lough Forbes Complex SAC.

2.6 General site management

In addition to the proposed measures, it is important that the restoration plan contributes to improving general site management. This includes considering issues such as:

- Fire prevention and response
- Management of littering/fly-tipping

Burning of the high bog can result in significant damage to a raised bog by removing peat-forming vegetation which reduces the capacity of the peat to retain water. This causes much more rapid surface run-off and therefore can result in more widespread drying out and increased peak flows in surrounding streams. Fisherstown Bog has been damaged in recent years through burning (Fernandez et al. 2014b); no recent fires have been reported at Ballykenny Bog (Fernandez et al. 2014c).

Issues such as littering, and fly-tipping are also common problems on raised bogs. Depending on the nature of the material dumped this can lead to pollution in surrounding areas.

Action 2.5: Prepare a fire prevention and control plan for Ballykenny Bog and Fisherstown Bog in consultation with local stakeholders.

It is proposed that a fire prevention plan is developed for Lough Forbes Complex SAC to identify past occurrences of fires, the likely causes and develop an effective plan to prevent fires in future as well as an appropriate response should a fire occur in the future. Issues such as fire prevention and management of littering/fly-tipping also need to be addressed as part of a wider strategy of raising public awareness on the importance of these habitats.

3 Drainage Management Plan

One issue that can cause concerns, particularly for local stakeholders, relates to whether restoration may result in increased flooding in the surrounding area. In many instances bog restoration has the opposite effect by returning more natural hydrological conditions whereby flow is attenuated and reaches the surrounding watercourses more slowly than when drains were present. This is evident at bogs such as Killyconny Bog SAC (000006) where extensive restoration has been carried out on cutover bog and there have been no adverse impacts on adjoining agricultural land.

Nonetheless, many individuals may remain unconvinced on these issues until several years after restoration has taken place. Therefore, in order to provide reassurance, an integrated drainage management plan for the bog and its surroundings has been developed as part of this restoration plan. The drainage management plan will be intended to support the conservation objectives for Lough Forbes Complex SAC by ensuring the drainage network can be maintained without impacting on the conservation objectives. The plan assesses the instances of existing impediments to the effective management of the drainage network (e.g., undersized culverts or channels) and provides recommendations in relation to remedial Works and maintenance Works going forward. Implementation of such measures will ensure that the risk of flooding will be significantly reduced.

Action 3.1: Implement the actions of the Drainage Management Plan for Ballykenny Bog and Fisherstown Bog in conjunction with local stakeholders.

Implementing the recommendations of this plan will require engagement with local stakeholders to ensure any management actions completed are carried out in line with best practice guidance.

4 Community benefits

Through consultation with the local community and other stakeholders it will be possible to develop ideas for maximising socio-economic benefits for the local community through restoration. These might include building or improving existing facilities where appropriate (i.e., tracks, board walks, bog bridges), encouraging the creation of small tourism enterprises, promoting the benefits to human health and well-being and enhancing the value of the site as an educational resource. There are many cases where local communities, including local businesses, are actively involved in or supporting the conservation and restoration of raised bogs across the country. Examples of this are found at Abbeyleix Bog (Co. Laois), Carrownagappul Bog SAC (Co. Galway), Girley Bog Natural Heritage Area (NHA) (Co. Meath), Lodge Bog (Co. Kildare) and Scohaboy Bog NHA (Co. Tipperary).

Ballykenny Bog and Fisherstown Bog already has a number of bog tracks/walkways and given Ballykenny's close proximity to Newtownforbes, offers significant potential for recreation and amenity provision. Any proposed amenity facilities will need to be implemented in a way that does not impact on the site-specific conservation objectives for the site.

Apart from immediate economic benefits, the restoration of raised bogs can provide many other benefits to the wider community, such as provision of clean water, flood attenuation and water flow regulation, preservation of archaeological artefacts and other sources of historical knowledge and, not least, helping Ireland reduce its national greenhouse gas emissions and, therefore, helping to combat climate change.

Action 4.1: Optimise the community benefits of the restoration plan.

As the restoration plan is further developed and implemented, opportunities to improve the recreation and amenity value of the bog and surrounding areas and promote local initiatives, while protecting and enhancing its natural values, will be explored by and with the local community. Promoting community involvement in the long-term management of the site both during and after restoration measures are carried out, will be encouraged.

5 Restoration Plan Implementation

5.1 Preparatory actions

Prior to implementation of the restoration plan several preparatory actions are required before construction of restoration measures can commence. A summary of these preparatory actions is outlined below:

- Hydrological characterisation collation of existing hydrological data, hydrological surveys, instrumentation with monitoring data (where necessary);
- Review of proposed restoration measures in line with best practice at the time of implementation (including exploring opportunities to implement enhanced measures);
- Detailed ecological surveys (primarily comprising surveys of cutover areas, but where necessary also includes high bog areas e.g., if ecotopes have not been surveyed in many years);
- Landownership Investigations (investigations into ownership, turbary rights etc.);
- Stakeholder consultation and community engagement (meeting with stakeholders to outline restoration plans and consider any concerns raised by the local community);
- Compensation/land acquisition (compensation or acquisition of lands required to implement the required restoration measures on private lands);
- Appropriate Assessment Screening;
- Compilation of tender/construction documents including preparation of health and safety file;
- Surveying and setting out of the works;
- Implementation of restoration measures (including construction supervision and contract administration);
- Post-works inspections and preparation of as-built survey information;
- Update of restoration plan to outline works completed and remaining works required in future. This includes updating status of all works within the NPWS GIS-based data viewer.

5.2 Progress to date

Significant progress has been made in implementing the proposed restoration plan at Lough Forbes Bog SAC, both in terms of progress with preparatory actions as well as implementation of substantial

restoration measures across the SAC. A summary of progress to date is outlined below:

5.2.1 Hydrological characterisation

Status - Complete

Detailed hydrological characterisation of Lough Forbes Bog SAC has been completed. This comprised detailed surveys of the high bog and cutover to collect data to enable the restoration plan to be refined, as well as identifying opportunities for enhanced restoration measures comprising cell bunding on the cutaway bog. The characterisation included a review of restoration measures implemented in the past by NPWS to identify the need for additional restoration Works in these areas.

5.2.2 Review of proposed restoration measures in line with best practice at time of implementation

Status - Complete

Following detailed hydrological characterisation of Lough Forbes Bog SAC in 2021, a comprehensive review of proposed restoration measures was completed which identified the potential to implement trench cell bunding in areas of the cutover bog. Given the relatively steep topography on the high bog, contour bunding was not considered to be a suitable restoration measure for this bog. Details of the cell bunding at Lough Forbes are illustrated in Map 2.

5.2.3 Detailed ecological surveys

Status - Complete

The most recent ecotope survey of Ballykenny Bog was completed in October 2011 which determined that at the time active raised bog (7110) covered Active Raised Bog covers 7.57ha (4.19%) of the high bog area. The highest quality example of Active Raised Bog consists of *Sphagnum* lawns, hummocks and pools. *Sphagnum* cover reaches 90% in certain locations. Active Raised Bog also includes some active peat forming flushes. The most recent ecotope survey of Fisherstown Bog was completed in September 2012, which determined that Active Raised Bog covers 1.39 ha (1.36%) of the high bog area. Central ecotope is absent from Fisherstown Bog, and there are very few *Sphagnum* pools present anywhere on the site. The sub-central ecotope present is of variable quality with the *Sphagnum* cover ranging from 34 to 90% composed mostly of hummocks, but also lawns.

In addition to the high bog survey, a cutover habitat survey was carried out in 2021 in accordance with Irish Wildlife Manual No. 128 'The Habitats of Cutover Raised Bog' (Smith & Crowley, 2020). This survey involved detailed mapping of the various vegetation communities occurring on the cutover bog and also classified these in terms of sensitivity to damage from restoration activities. Most areas were found to be of negligible or lower sensitivity, with some smaller pockets of medium sensitivity vegetation. This mapping together with mapping of the high bog ensures the restoration plan takes into account the existing sensitive habitats present on site to minimize potential impacts. and also establishes a baseline status that can be used to monitor the results of measures.

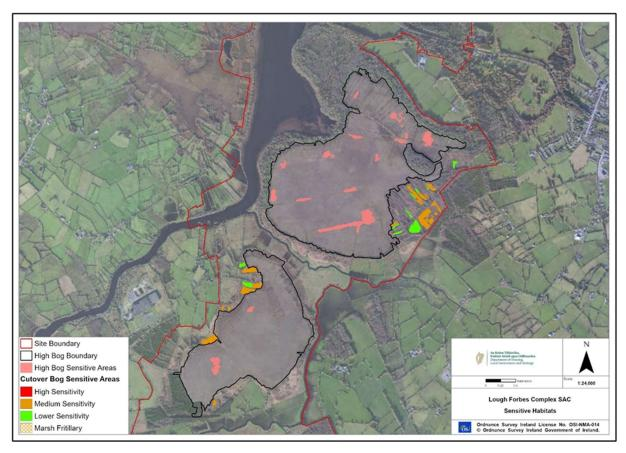


Figure 5.1 Sensitive habitats mapped at Lough Forbes Complex SAC

5.2.4 Landownership Investigations

Status - Complete

Comprehensive landownership investigations have been completed at Lough Forbes Bog SAC. These have identified that there is a mixture of public and private ownership, with some areas of unregistered land. In addition, there are some areas where private individuals hold turbary rights. These investigations have identified individuals to be consulted at the nest stage in the restoration plan implementation process.

5.2.5 Stakeholder consultation and community engagement

Status - Ongoing (partially complete)

Comprehensive stakeholder consultation and community engagement has been carried out at Lough Forbes Bog SAC. This has included meeting with many private individuals owning the freehold or having a turbary right at the bog.

5.2.6 Compensation/land acquisition

Status - Ongoing (partially complete)

Compensation has been offered to all landowners and turbary right holders within the bog. Many landowners have now accepted compensation, with a small number of individuals that have outstanding concerns to be resolved. These discussions are ongoing and it is anticipated that these issues will be resolved.

5.2.7 Appropriate Assessment Screening

Status - Complete

An Appropriate Assessment Screening report has been prepared to consider the potential for significant effects on any European Sites from the implementation of the restoration plan at Lough Forbes Bog SAC. As the bog has been selected as a Special Area of Conservation for the presence of raised bog habitats, the proposal to allow restoration measures to take place in Lough Forbes Bog SAC is directly connected with and necessary to the management of this site as a European site. The proposed restoration measures are essential to support the reestablishment of appropriate hydrological conditions within the SAC to enable nature conservation targets for Active Raised Bog (ARB) at this SAC to be met.

However, following a precautionary approach and to inform a risk assessment, screening for Appropriate Assessment was undertaken to assess, in view of best scientific knowledge and in view of the conservation objectives of those European sites considered, whether or not the project, individually or in combination with other plans or projects, is likely to have a significant effect on any European site.

The findings of this screening exercise determined that the proposed restoration measures:

- Will not give rise to potential likely significant effects on the Qualifying Interests/Special
 Conservation Interests of any other European site within the project's zone of influence, in
 view of best scientific knowledge and in view of the conservation objectives of those sites;
 and
- Will not give rise to potential in-combination or cumulative effects with the other plans or projects considered.

5.2.8 Compilation of tender/construction documents and Health & Safety file

Status – Phase 1 Complete (further phases required)

A work package comprising details of restoration measures that could be implemented (where landowner permissions were in place) has been compiled together with detailed specifications for the proposed measures (including the high bog contour bund). In addition, a health and safety file has been compiled to ensure the Works could be carried out in accordance with the Safety, Health and Welfare at Work (Construction) Regulations. Generally, this work involves the following activities:

- Identify hazards arising from the design of the various schemes.
- Eliminate these hazards, or where not practicable to do so, reduce the risk of these hazards.

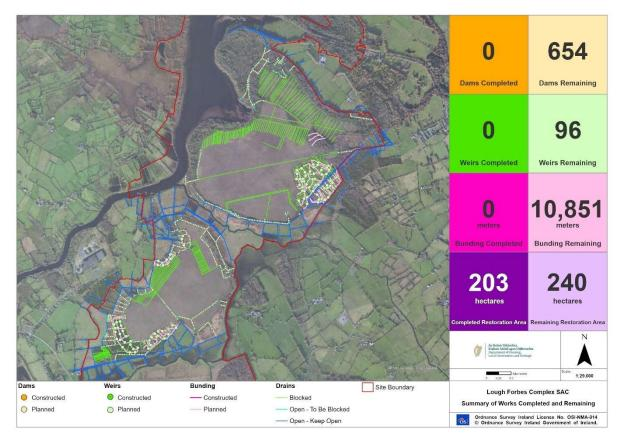


Figure 5.2 Proposed Restoration Works at Lough Forbes



Figure 5.3 Contract Drawing of proposed Restoration Works at Ballykenny Bog



Figure 5.4 Contract Drawing of proposed Restoration Works at Fisherstown Bog

5.2.9 Surveying setting/out of the Works

Status - Not commenced

The surveying and staking out of drains and dams can be difficult due to the nature of the bog environment. Vegetation and soft ground conditions can make identification of features and surveying, difficult and potentially dangerous. The setting out of the Works is generally done using bamboo stakes to mark the locations of the restoration features which are to be constructed such as the dams or bunds. Setting out for Phase 1 restoration Works has not commenced yet; however, this is due to commence in late 2022. This activity provides an additional opportunity to review the restoration measures in detail on the ground and where necessary minor modifications can be made (e.g., adjusting the placement of particular dams due to dense vegetation coverage or alignment of bunds due to ground conditions). This ensure that the risk of damage to the raised bog is minimized as inadequate planning can increase the risk of machines entering unsuitable areas.



Figure 5.5 High Bog Drain in Lough Forbes to be staked out and blocked

5.2.10 Implementation of restoration measures

Status – Phase 1 Complete (further phases required)

It is envisaged that the Construction phase of the proposed Restoration measures will commence in 2023. It is envisaged that almost 11km of bunding will be constructed and 654 dams installed.

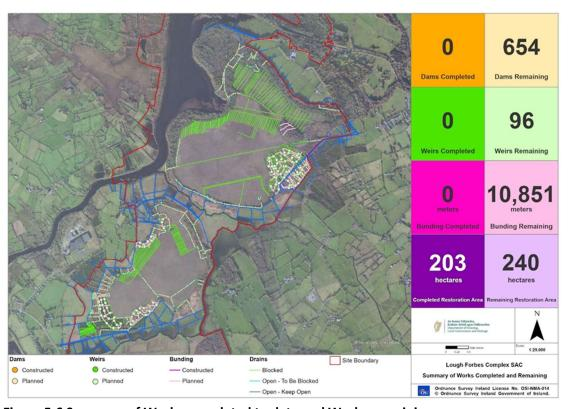


Figure 5.6 Summary of Works completed to date and Works remaining

5.2.11 Post-Works inspections and preparation of as built survey information.

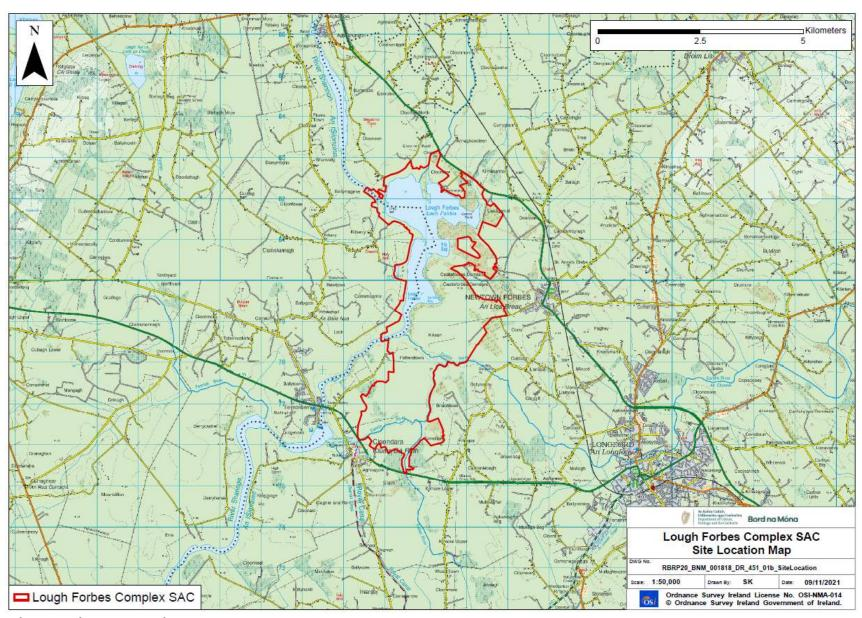
Status - Not commenced

Following implementation of restoration measures post-Works inspections will be carried out and an as-built drawing prepared. This will include detailed aerial surveys of the bog to collect high-resolution ortho-imagery and oblique images to ensure a detailed as-built drawing can be prepared.

5.2.12 Update of restoration plan to outline Works completed and remaining Works required in future.

Status - Ongoing

This restoration plan will be updated with the details of the Works completed and details of the restoration measures remaining to be implemented. It is anticipated that the majority of the restoration Works will be implemented in 2023, with any outstanding actions completed over the coming years when consent from landowners is received. As this restoration plan is a live document, restoration measures will be reviewed on an ongoing basis as experience and best-practice evolves nationally and internationally.



Map 1 - Lough Forbes Complex SAC Boundary



Map 2 - Lough Forbes Complex SAC Restoration Proposals

6 References

Fernandez, F., Connolly K., Crowley W., Denyer J., Duff K. & Smith G. (2014a) Raised Bog Monitoring and Assessment Survey 2013. Irish Wildlife Manuals, No. 81. National Parks and Wildlife Service, Department of Arts, Heritage and Gaeltacht, Dublin, Ireland.

Fernandez, F., Connolly, K., Crowley, W., Denyer J., Duff, K. & Smith, G. (2014b) Raised bog monitoring and assessment survey 2013 – Fisherstown Bog – Site Report. National Parks and Wildlife Service, Department of Arts, Heritage and Gaeltacht, Dublin, Ireland.

Fernandez, F., Connolly, K., Crowley, W., Denyer J., Duff, K. & Smith, G. (2014c) Raised bog monitoring and assessment survey 2013 – Ballykenny Bog – Site Report. National Parks and Wildlife Service, Department of Arts, Heritage and Gaeltacht, Dublin, Ireland.

Fossitt, J. (2000) A Guide to Habitats in Ireland. The Heritage Council, Ireland.

Kelly, L. & Schouten, M.G.C. (2002) Vegetation. In: Schouten, M.G.C. (ed.), Conservation and restoration of raised bogs: geological, hydrological and ecological Studies. Dúchas — The Heritage Service of the Department of the Environment and Local Government, Ireland; Staatsbosbeheer, the Netherlands; Geological Survey of Ireland, Dublin. pp. 110-169.

Mackin, F., Barr, A., Rath, P., Eakin, M., Ryan, J., Jeffrey, R. & Fernandez Valverde, F. (2017a) Best practice in raised bog restoration in Ireland. *Irish Wildlife Manuals, No. 99*. National Parks and Wildlife Service, Department of Culture, Heritage and the Gaeltacht, Ireland.

Mackin, F, Flynn, R, Barr, A & Fernandez-Valverde, F. (2017b) Use of geographical information system-based hydrological modelling for development of a raised bog conservation and restoration programme. *Ecological Engineering*, 106(Part A); pp. 242-252.

NPWS (2015a) Lough Forbes Complex SAC (site code 001818) Conservation objectives. National Parks and Wildlife Service, Ireland. (http://www.npws.ie/sites/default/files/protected-sites/conservation objectives/CO001818.pdf)

NPWS (2015b) Lough Forbes Complex SAC (site code 001818) Conservation objectives supporting document - raised bog habitats. National Parks and Wildlife Service, Ireland. (http://www.npws.ie/sites/default/files/publications/pdf/Lough%20Forbes%20Complex%20SAC%20 (001818)%20Conservation%20objectives%20supporting%20document%20-%20Raised%20Bog%20h abitats%20[Version%201].pdf)

Regan, S., Swenson, M., O'Connor, M. & Gill, L. (2020). Ecohydrology, Greenhouse Gas Dynamics and Restoration Guidelines for Degraded Raised Bogs. A report prepared for the Environmental Protectional Agency, Ireland.

Smith, G.F. & Crowley, W. (2020) The habitats of cutover raised bog. Irish Wildlife Manuals, No. 128. National Parks and Wildlife Service, Department of Housing, Local Government and Heritage, Ireland.

7 Glossary & Acronyms

ACTIVE RAISED

BOG (ARB) Areas of uncut raised bog where the conditions are right for peat to continue

to form, and where species of plants and animals typical to intact bogs can thrive. ARB is listed as a priority habitat in Annex I of the Habitats Directive.

ANNEX I Annex I of the EU Habitats Directive lists natural habitats types of Community

interest whose conservation requires the designation of SACs.

ANNEX II Annex II of the EU Habitats Directive lists animal and plant species of

Community interest whose conservation requires the designation of SACs.

BIODIVERSITY A general term used to describe all aspects of biological diversity including the

number of species present in a given environment, the genetic diversity present within a species and the number of different ecosystems present within

a given environment.

BOG WOODLAND Woodland formed on a wet peaty substrate, with permanently high

groundwater level. The water is poor in nutrients (ombrotrophic) and the ground surface has high cover of bog moss species, with active peat accumulation taking place. Bog Woodland is listed as a priority habitat in Annex I of the Habitats Directive. It differs from dry woodland on bog where peat

accumulation is not taking place.

BUNDING An impervious embankment of material (peat or other) that provides a barrier

to retain water behind it.

CARBON

SEQUESTRATION The capture and long-term storage of atmospheric carbon dioxide, including

that accumulated by a bog or fen.

CATCHMENT An area of land contributing water that drains to a defined point. The term river

catchment refers to the area of land that drains into a particular river system

and is synonymous with the term drainage basin or watershed.

CUTOVER Areas of bog that have been previously cut (by hand or by mechanical means),

although not down to the underlying inorganic substrate. Cutover areas normally consist of a mosaic of cut areas, face banks, pools, drainage ditches,

uncut areas of peat, scrub, grassland etc.

DEGRADED

RAISED BOG (DRB) The area of high, uncut bog which has been damaged by human activities but

which could be restored to active raised bog again through restoration measures within a period of 30 years. It is listed in Annex I of the Habitats

Directive.

ECOLOGY The study of the interactions between organisms, and their physical, chemical

and biological environment.

ECOSYSTEM

SERVICES Humankind benefits from a multitude of resources and processes that are

supplied by ecosystems. Collectively, these benefits are known as ecosystem services and include products like clean drinking water and processes such as

the decomposition of wastes.

EROSION The processes whereby the materials of the earth's crust are dissolved, or

worn away and simultaneously moved from one place to another by natural processes which include weathering, solution, corrosion and transportation.

EVAPOTRANSPORATION

Water loss to the atmosphere from soil and other surfaces (evaporation) and

vegetation (transpiration).

FACEBANK Areas at the edge of the high bog where peat cutting has taken place. This is

an ecotope that is highly degraded and absent of typical Sphagnum species.

FAUNA Animal life.

FAVOURABLE CONSERVATION CONDITION

This is the condition of a habitat or species considered to be favourable at site level. Favourable conservation condition is defined by site-specific conservation objectives (SSCOs). The maintenance of habitats and species within sites at favourable condition will contribute to the maintenance of favourable conservation status of those habitats and species at a national

level.

FAVOURABLE CONSERVATION STATUS

According to the Habitats Directive the conservation status of a natural habitat will be taken as "favourable" when: its natural range and areas it covers within that range are stable or increasing, and the specific structure and functions which are necessary for its long term maintenance exist and are likely to continue to exist for the foreseeable future, and the conservation status of its typical species is favourable.

71 1

FLORA Plant life.

FLOW

ATTENUATION Slowing flow of water out of an area. This is a common method for reducing

risk of flood in urban areas whereby diversion channels store water in attenuation ponds. Intact peatlands typically offer natural flow attenuation through slowing flow as a result of higher storage capacity and increased hydraulic roughness, while degraded peatlands are much less effective at

attenuating flow as the peat is dried out encouraging overland flow.

HABITAT Refers to the environment defined by specific abiotic and biotic factors, in

which a species lives at any stage of its biological cycle. In general terms it is

a species' home.

HABITATS

DIRECTIVE Council Directive 92/43/EEC of 21 May 1992 on the conservation of natural

habitats and of wild fauna and flora.

HEAD Hydrological term which is a measure of the height to which water can raise

itself above an arbitrary given level or datum.

HIGH BOG The area of bog which has not previously been cut.

HYDROLOGICAL PROCESSES

The movement of water through a catchment area including freshwater and

seawater inputs, water level changes and drainage mechanisms which are all

influenced by the underlying geology.

LAGG A term used to describe the natural habitat that occurs in the transitional zone

between the bog and the mineral soil around a raised bog. Few intact lagg

zones remain around raised bogs in Ireland as they are typically the first location to be damaged by drainage.

LIDAR A remote sensing technology that measures vertical surface elevation by

illuminating a target with a laser and analysing the reflected light usually obtained using a low-flying aeroplane. This provides detailed information on

the surface elevations across an area.

LIFE An EU financial instrument supporting environmental and nature conservation

projects throughout the EU.

MARGINAL DRAIN Drains on the margins of a raised bog typically on cutover for the purpose of

draining spread-grounds to facilitate turf-cutting.

MICROTOPOGRAPHY Variations in elevation at a relatively small scale. Generally the higher points

are no more than a metre higher than the low points, and only a couple of metres across. On a high bog this consists of hummocks, hollows, pools, flats

and lawns.

MINEROTROPHIC Refers to soils and vegetation whose water supply comes mainly from streams

or springs. This water has flowed over or through rocks or other minerals, often acquiring dissolved chemicals which raise the nutrient levels and reduce the

acidity.

NATURAL HERITAGE

AREA (NHA) These are conservation areas designated for protection under The Wildlife

(Amendment) Act 2000. NHAs are considered important for the habitats present or which holds species of plants and animals whose habitat needs

protection.

NPWS National Parks and Wildlife Service.

OMBROTROPHIC Refers to a type of peatland that receives all of its water and nutrient from

precipitation falling directly on its surface.

PIEZOMETER A piezometer is a device used to measure head. In the case of groundwater a

piezometer will provide head at a given point.

PEAT-FORMING

HABITAT These are habitats where peat is actively forming. It includes typical

ombrotrophic raised bog vegetation as well as lagg or fen vegetation that

indicate that peat is actively forming.

PRIORITY HABITAT A subset of the habitats listed in Annex I of the EU Habitats Directive. These

consist of habitats which are in danger of disappearance and whose natural range mainly falls within the territory of the European Union. These habitats are of the highest conservation status and require measures to ensure that

their favourable conservation status is maintained.

RAISED BOG Rain-fed peatland ecosystems that develop primarily in areas with topographic

depressions, where drainage may be impeded by a high groundwater table, or by low permeability of the underlying substrata such as clay. Peat accumulation, over time, elevates the ground surface above surrounding areas

to form a raised dome.

RESTORATION ZONE A specified area within a site where restoration measures have been proposed.

Restoration zones have been defined for each raised bog SAC based on factors including hydrological conditions, existing and expected habitats following restoration. This allows restoration measures for each raised bog

SAC to be split into manageable units.

SITE-SPECIFIC

CONSERVATION OBJECTIVE

A site-specific conservation objective aims to define the favourable conservation condition of a habitat or species at site level. The maintenance of habitats and species within sites at favourable condition will contribute to the maintenance of favourable conservation status of those habitats and species

at a national level.

SPECIAL AREA

OF CONSERVATION Area designated for the conservation of habitats and/or species under the

Habitats Directive.

SPREAD-GROUNDS Area where turf is spread after cutting to dry out, typically drained cutover bog

or agricultural areas adjacent to the high bog.

STATUTORY NATURE

RESERVE A Statutory Nature Reserve is an area of nature conservation interest that has

been designated by Ministerial Order under the Wildlife Act, 1976.

SUBSIDENCE Term referring to the sinking of land resulting from natural activity or human

activity. Within peat subsidence occurs due to loss of water for example as a

result of drainage.

TILL Geological term referring to unsorted material deposited by glacial ice and

showing no stratification. It is often referred to as boulder clay.

TOPOGRAPHY The arrangement of the physical features of an area.